September 2018

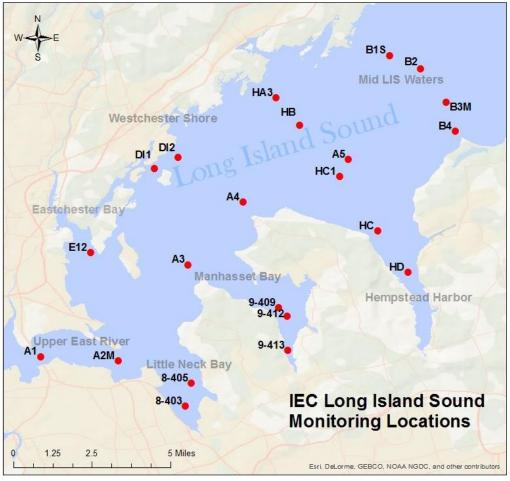
Ambient Water Quality Monitoring in the Western Long Island Sound

SURVEY 12: 9/11/2018

INVESTIGATION NUMBER: 17837







As part of its ongoing water pollution abatement program, NEIWPCC (IEC District) has started its 28th consecutive summer ambient monitoring survey in western Long Island Sound and the upper East River on Tuesday, June 26th.

During the summer 2018, IEC staff will perform 12 weekly surveys each summer of 22 stations in the far western Long Island Sound. The 12 surveys will include weekly *in situ* measurements of water temperature, salinity, dissolved oxygen, pH, and Secchi disk depth. Measurements at each station will be taken one meter below the surface, at mid-depth, and one meter above the bottom. 6 of the 12 surveys will include collection of additional samples for parameters relevant to hypoxia at 11 of the 22 stations (station in **bold**). These samples will be analyzed for nutrients, Biochemical Oxygen Demand (BOD), Total Suspended Solids (TSS), and chlorophyll a, in addition to the suite of *in situ* parameters listed above.

The specific nutrient parameters that will be analyzed include Ammonia, Nitrate+Nitrite, Particulate Nitrogen, Orthophosphate/DIP, Total Dissolved Phosphorus, Particulate Phosphorus, Dissolved Organic Carbon, Particulate Carbon, Dissolved Silica, and Biogenic Silica.

STATION	LATITUDE DD	LONGITUDE DD
E-12	40.8487	-73.8045
A1	40.8013	-73.8268
A2M	40.7992	-73.7913
8-403	40.7778	-73.7608
8-405	40.7888	-73.7582
A3	40.8433	-73.7590
9-409	40.8240	-73.7175
9-412	40.8200	-73.7135
9-413	40.8041	-73.7133
A4	40.8725	-73.7343
A 5	40.8923	-73.6853
B1S	40.9403	-73.6667
B2	40.9343	-73.6520
взм	40.9187	-73.6403
B4	40.9054	-73.6360
DI1	40.8883	-73.7748
DI2	40.8930	-73.7642
H-A3	40.9207	-73.7187
Н-В	40.9080	-73.7090
Н-С	40.8590	-73.6717
H-C1	40.8853	-73.6903
H-D	40.8402	-73.6572

NEIWPCC -IEC District www.neiwpcc.org www.iec-nynjct.org

2800 Victory Blvd., Building 6S, Room 106 (College of Staten Island-CUNY

Staten Island, NY 10314 Phone: (718) 982-3792 Fax: (718) 698-8472

campus)

epowers@iec-nynjct.org

Date	Survey Number	Parameters
6/26/18	Long Island Sound 1	In situ
7/3/18	Long Island Sound 2 and Nutrients	In situ, nutrients, chlorophyll a, BOD, TSS
7/10/18	Long Island Sound 3	In situ
7/17/18	Long Island Sound 4 and Nutrients	In situ, nutrients, chlorophyll a, BOD, TSS
7/24/18	Long Island Sound 5	In situ
7/31/18	Long Island Sound 6 and Nutrients	In situ, nutrients, chlorophyll a, BOD, TS
8/7/18	Long Island Sound 7	In situ
8/14/18	Long Island Sound 8 and Nutrients	In situ, nutrients, chlorophyll a, BOD, TS
8/21/18	Long Island Sound 9	In situ
8/28/18	Long Island Sound 10 and Nutrients	In situ, nutrients, chlorophyll a, BOD, TS
9/4/18	Long Island Sound 11	In situ
9/11/18	Long Island Sound 12 and Nutrients	In situ, nutrients, chlorophyll a, BOD, TS





This summer, 12 surveys are scheduled between late June and mid-September and include sample collection for nutrients, chlorophyll a, biochemical oxygen demand (BOD), and total suspended solids (TSS) analysis.

Samples for chlorophyll a and TSS will be collected at each station during 6 of the 12 surveys (every other week starting 7/3/2018). Samples for nutrient and BOD analysis will be collected at 11 of the 22 stations during 6 of the 12 surveys (every other week starting 7/3/2018), which includes both embayment and open water locations.

SURVEY # 12 AT A GLANCE

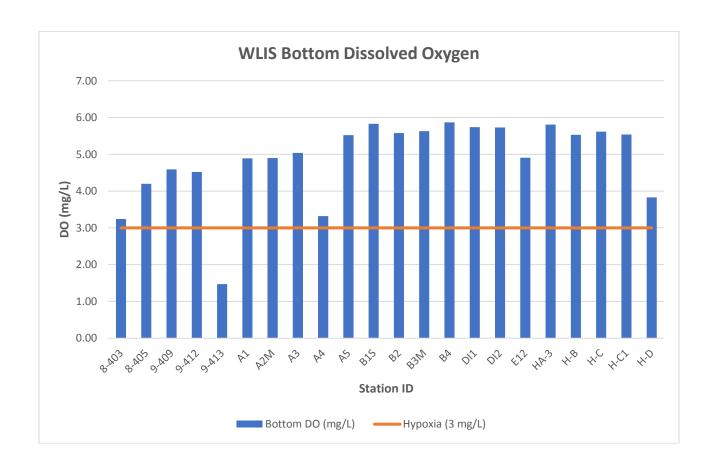
Hypoxia (DO <3.00 mg/L)	1.47 mg/L at Station 9-413 (Bottom 0.78m)
Lowest Surface DO concentration	4.01 mg/L
Lowest bottom DO concentration	1.47 mg/L
Average surface DO concentration	5.36 mg/L
Average bottom DO concentration	4.87 mg/L

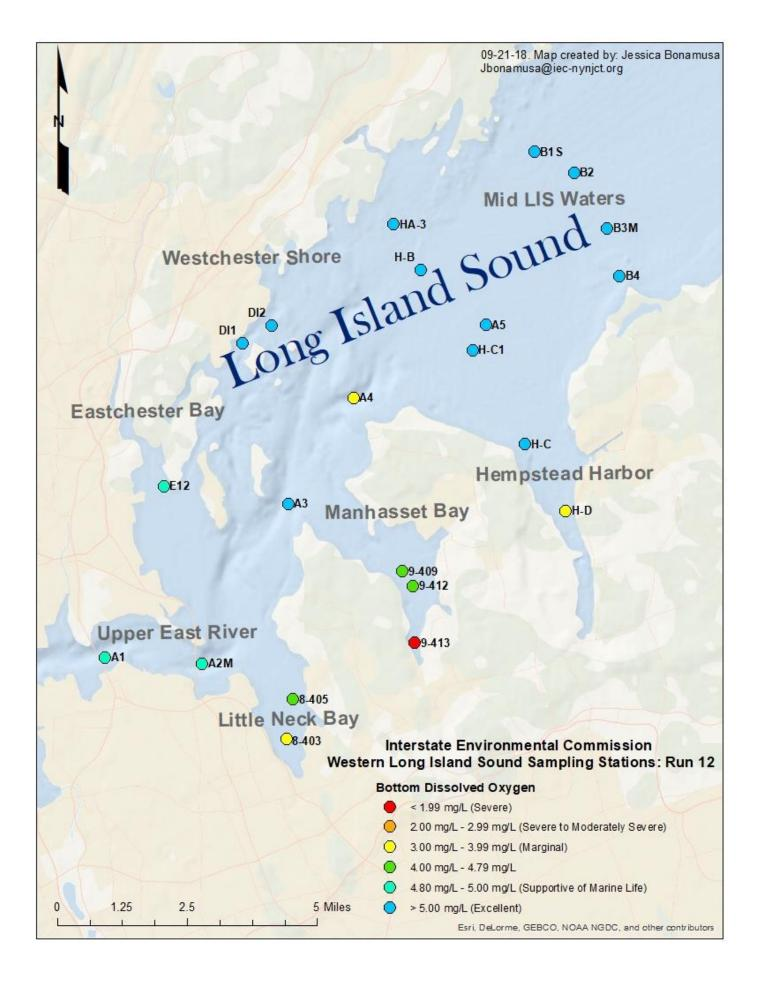
Average surface water temperature	22.03°C
Average bottom water temperature	22.0°C
Average water column ΔT	0.33°C
Average surface salinity	25.94 ppt
Average bottom salinity	26.04 ppt

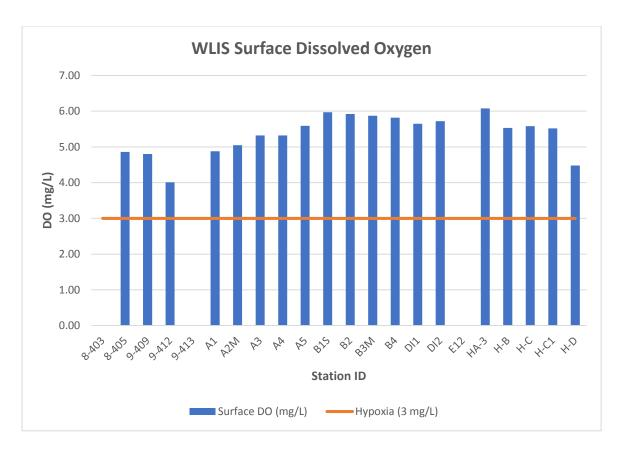
One site (9-413) exhibited hypoxia, at bottom depth.

Atmospheric temperatures during the time of the survey ranged between 72°F and 78°F. The weather conditions were overcast, with early fog. There was no precipitation during the survey, there was 2.0" of precipitation in the 24 hour period prior to sampling, as recorded at LaGuardia Airport. The survey started at 06:33 and ended at 10:23, with low tide at 07:19 and high tide at 12:39 as per the NOAA tide table at New Rochelle.

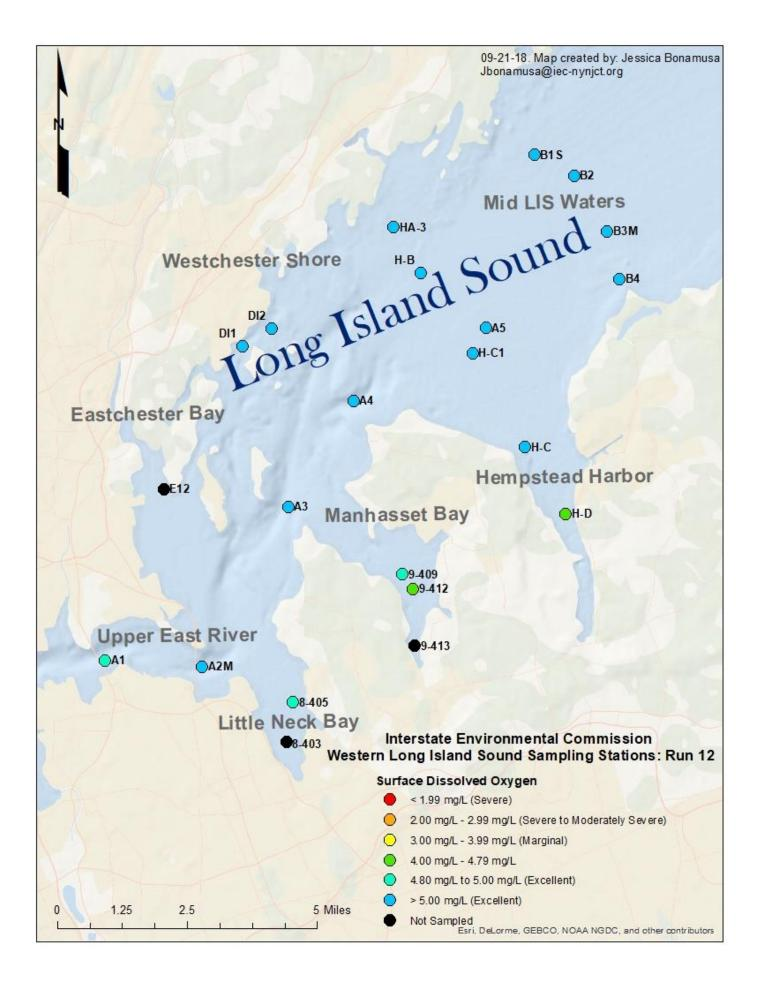
Marine organisms need oxygen to live, and low concentrations can have serious consequences for a marine ecosystem. Hypoxia occurs when dissolved oxygen ("DO") concentrations become low. The Long Island Sound Study defines hypoxia as DO values which are below a concentration of 3.00 mg/L (EPA, 2000).







Note: Only bottom DO was measured at stations 8-403, 9-413, and E12 due to shallow depth.



SECCHI DISK DEPTH

Secchi disk measurements ranged from 2.0 feet to 6.0 feet. The deepest reading was taken at stations B2. The shallowest reading was taken at station 9-413.

CITATIONS

US EPA. 2000. Ambient aquatic life water quality criteria for dissolved oxygen (saltwater): Cape Cod to Cape Hatteras. EPA-822-R-00-012. Office of Water, Washington, DC. p. 49.